You Missed A QC Seed, Now What?

Harry Wagner, Weston Solutions Garrick Marcoux, Weston Solutions Elise Goggin, USACE EM CX





US Army Corps of Engineers_®



Trust. Performance. People.

Committed to Creating a Better Tomorrow



You Missed A Seed, Now What? Making The Most Of Your Quality Program



"Good decisions come from experience. Experience comes from making bad decisions." – Mark Twain

Trust. Performance. People.

Committed to Creating a Better Tomorrow

Pop Quiz!

- →Do we need to seed on transects in a Remedial Investigation?
- What information do you record when you are seeding?
- Does every MQO failure require corrective action?



What Are the Main Failure Modes?

Most seed failures fall into one of these five basic categories :

- Positioning
- Detection
- Targeting
- Classification
- Intrusive

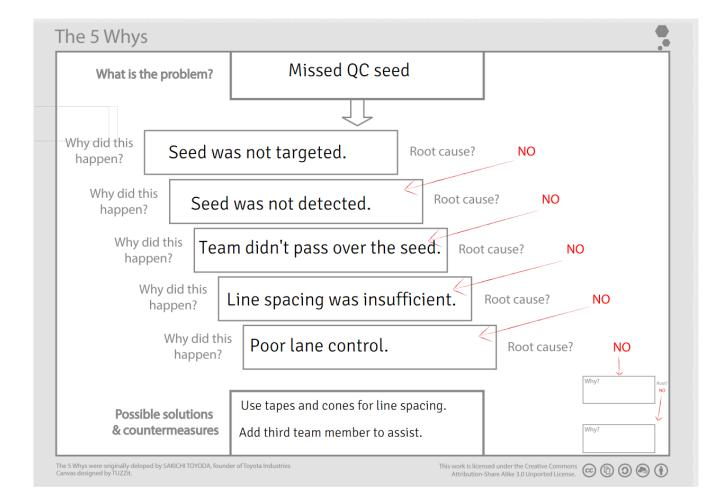




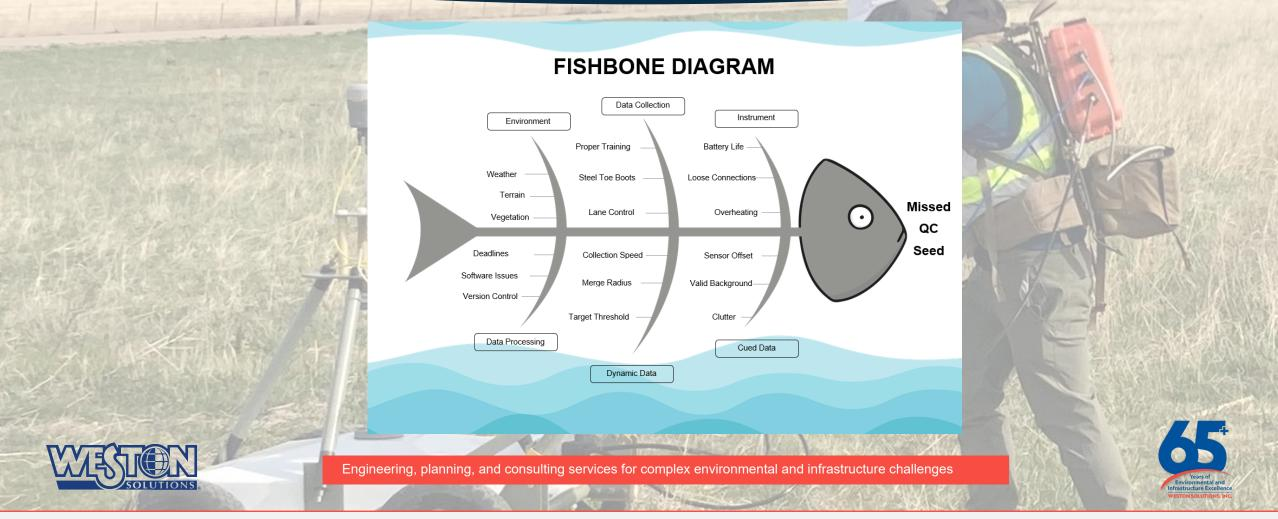
Engineering, planning, and consulting services for complex environmental and infrastructure challenges

How Do You Find The True Root Cause?





How Do You Find The True Root Cause?



Weston Solutions, Inc.

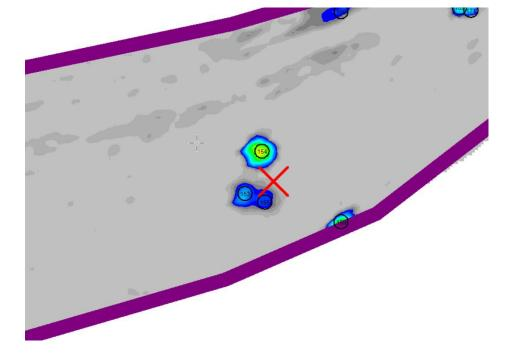
Positioning Failures



Initial Corrective Action

→Add more targets!

Additional Corrective Action



→Collect data with IMU to correct for tilt

Detection Failures

Did you pass the AM and PM IVS tests?
Do the field notes tell you anything?
Are there other seeds in the grid?
Are there other targets in the grid?
Is the seed too deep?

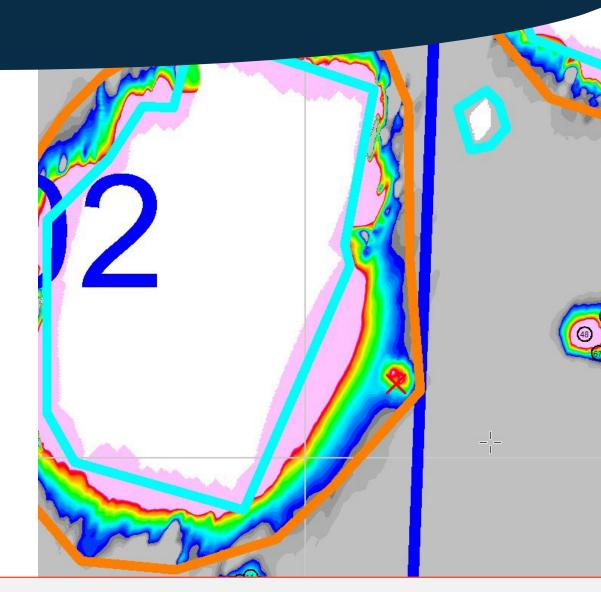






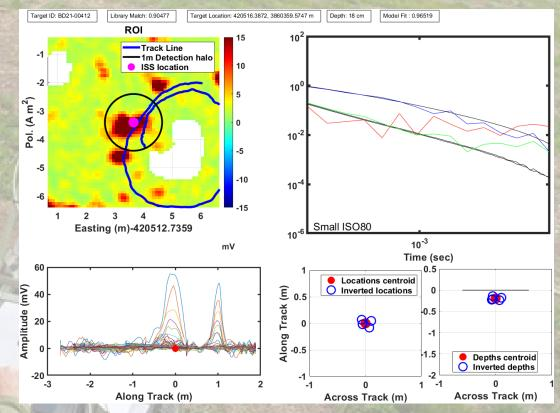
Targeting Failures

- Is your targeting failure actually a positioning or detection failure?
- → Did the QC Geophysicist screw up with where they planted the seed? Make a Blind Seed Plan!
- \rightarrow Are there dipole picks at each end of the seed?
- → We have started using non -blind seeds in challenging areas and providing the ground truth for these items to the data processor to assist in positioning and targeting TOI.



Classification Failures

- > There is a fine balance between paring down the dig list and removing actual TOI.
- Is more automation better to remove the human factor?
- → We have seen Cat 3 targets on seeds with nearby Cat 1 targets (but not close enough to meet MQOS).
- \rightarrow Should seeds be placed in cluttered areas?






Engineering, planning, and consulting services for complex environmental and infrastructure challenges



Intrusive Failures

→Set expectations!

- →Review data and provide feedback as quickly as possible.
- →Can a geophysicist be considered essential personnel and join the initial intrusive effort?



How Do We Explain Failures To Our Clients and Stakeholders?

Communication is key!

- → Explain the purpose of QC seeds and set expectations during QAPP development and the TPP process, before there is a failure.
- → When you are doing QC and encounter a missed seed, the best thing you can do is <u>respond quickly</u>.
- → Let the QA geophysicist know that there is an issue as soon as identified but wait until we have a root cause analysis and corrective action complete to share it with stakeholders.
- → At that time, you should be able to answer any concerns they may have and manage expectations.



How Do You Share This Information Across Your Organization?

RCA Tracker

05ave 👓 🖫 9	• C+ •		RCA Tracker_draft.xhx V Description			Wagner, He	пу 🤯 🖉	- 10	σ
Home Insert	Page Layout	Formulas	Data Review View Automate Help Acrobat					Comments	남 Sh
GCopy ~	Calibri B I <u>U</u> ∽		A [×] ≡ ≡ ⊕ → ∅ Wrap Test General → ≡ ≡ Ξ ⊡ ⊡ ⊠ Merge & Center → \$ → % ♥ 18 -28 Formal	ional Format as Neutral	Bad Good Calculation Check Coll Inset Delete Format	∑ AutoSum * A Z ↓ Fill * Sort & Fir Clear * Filter * Sel		Sensitivity	
Clipboard 5	F	ont	G Alignment G Number G		Styles Cells	Editing	Analysis	Analysis Sensitivity	
* I X	√ fx								
A B C		С	D	E	F	G	н	1	1
Project	Phase	Failure Mode	Description	QA vs QC	CA	CA Mode	Submitted to USACE	USACE	
			offset in the IVS and production data.		to the base station.				
Former Camp Maxey	Dynamic	Software	AM IVS for Sensor 2 missed positional data and the PM test was collected at 5 Hz instead of t required 10 Hz. The Mesa 3 data logger has been freezing up and during hard reboots system settings are restored.		Retraining of field team on data logger settings so project specific settings ca be confirmed.	n Retrain	6/21/2022	6/22/2022	
Former Camp Maxey	Cued	Human Error	Antenna Height - Data coming out MM2x2 is already IMU corrected coordinates. The processing did not account for this.	ac	Applying antenna height of 0 in UX-Analyze to prevent double correction. Reprocessing with this fixed data.	Retrain	6/21/2022	6/22/2022	
Former Camp Maxey	Dynamic	Human Error	EM61 System 2 failed the offset MQD in the IVS for both AM and PM tests on May 6, 2022, an System 6 failed the offset MQD in the IVS for the PM test.	d ac	The field team was reminded to maintain straight lines when collecting the IV data. The positioning system must pass directly over the flags that mark the location of the IVS items.	S Retrain	10/24/2022	11/17/2022	
Former Camp Maxey	Dynamic	Software	The EM61 was set to SHz instead of 10Hz. 2 days of data needed to be recollected at the appropriate setting.	ac	Retraining of the field crew in appropriate settings and procedures for verifyin them	Retrain	10/24/2022	11/17/2022	
Former Camp Maxey	Seeding	Hardware	QC seed not target within 50cm MQO because the ground truth was off by 80cm. During QC seeding the RTK GPS had lost communication with the base station.	QC	QC Geophysicist will ensure that he or she has RTK fix when shooting in seed coordinates.	Retrain	9/22/2022	11/17/2022	
Former Camp Maxey	Static	Process	Evaluation of background decay plots revealed the background used to level the dataset including the QC seed was strange compared to the other data recorded at that bkg location	. QC	Recollect cued data that used that big shot to level the data. Evaluate all big decay plots for this issue elsewhere. Update SOP	SOP	10/26/2022	11/8/2022	
Former Camp Maxey	Dynamic	Process	Blind QC seed in grid A12 (Whisenhunt property) was detected, however picks were placed at each end of the east-west seed and neither target was within the 50 cm MQO for horizontal offset. It has been general practice to manually select targets located between isolated pairs peaks. The data analyst neglected this additional target selection for the Whisenhurt proper and the selection of the selection of the Western selection of the Western Western and the selection of the selection of the Western Selection for the Western Western and the selection of the selection of the Western Selection of the Western Western and the selection of the selection of the the s		The Whilsenhunt data were reexamined. 87 additional targets were added between isolated pairs of peaks. The data analyst was reminded to do as such for future properties.	h Retrain	12/21/2022	12/22/2022	
Former Camp Maxey	Static	Human Error	Blind QC seed in grid A14 (Whisenhunt property) was detected, however the anomaly and corresponding target were offset to the southwest and outside of the 50 cm MQO for horizont offset	ac QC	Dataset containing failed seed collected on 10/17 with RTS was recollected with RTK. Control points established for the RTS had errors in the methods use during establishment. The field crew was retrained to prevent future errors.	d Retrain	12/21/2022	12/22/2022	
Mount Owen RI	Intrusive	Process	26 targets in the burn area were measured over the 25cm MQO from their predicted location	s. QC	Review of the MQOs and SOPs with retraining for RTK systems. Reinforce importance of multiple measurements for multiple sources.	Retrain	6/30/2022	7/1/2022	
Mount Owen RI	Intrusive	Process	Bind sed was properly classified but not recovered during intrusive activities.	QC	The degisers will be a bandler on MK 5095 and will have be excession use bandle instruments for the bandling output of the impaction the same days of target excession and if this is not possible, the subject to same and the same same same same same same same sam	n tt Retrain	10/17/2022	12/19/2022	

Lesson Learned Portal

II VALSU	IN	SharePoint							
BROWSE ITEMS LIST									🖸 SHARE 🏠 FOLLOW
Portal 365 > Operations				1 10				Search t	this site v D
Company and the second s					ality Observations		Service and an and a service of the		Standard States
Operat	tions S	apport Sites App	ps & I	nfo Commu	nities Proj & Prop I Need To 🚟 ScheduleTr	ack 😮 Portal Help			
ome	⊕ ne	w item or edit t	his li	st					
ternal Market Content	All Item	My Entries	Fit	id an item	Q				
Debriefs	✓ Ec	lit Event Title:		Date Occurred:	Event Description:	Recommendations:	Preventive Actions:	Category:	Key words:
Aarketing		SLAM Batteries		12/28/2022	Krisdonia 50,000mAh batteries provided with stencil die rapidily, are not rugged enough for long term use and do not allow for hot swap capability.	Switched to Indi Pro 270wH V-mount style batteries. These have lasted	Purchase/request Indi Pro V-mount style batteries prior to field work.	Other	SLAM, Stencil, Battery, Batteries, V-Mount, Krisdonia, power, hot swap,
hotos						5-6 hours (compared to 0.5-3 hrs for previous style battery), have a charger that cuts power to prevent overcharging, are much more			
Presentations & Papers						rugged/durable, and allow for battery hotswaps.			charging, Indi Pro
ternal Community of actice	ų	Processsing Dynamic MetalMapper	11/18/2022	11/18/2022	the software (Version 2022.1) that causes the latency correction applied to the mono5 in the located database to be lost when running the 'Determine CAT' tool. If the	From Seequent: If you do have to run the tool again, for this reason for example, please run the "Create Located database" again first. This will reset the Monostatic channel back to what it should be. Then when you run the Determine CAT tool, your amp anomaly grid should have the	Anytime you re-run your determine CAT tool, make sure you re-created your located database.	Other	Dynamic, Metalmapper2x2 MM2x2, latency, Determin CAT
ocuments & Yammer		2x2 Data							CAI
rogram Site Links				tool is ran a second time, for any reason, the latency correction will be lost. The main reason we tend to re- run the tool is due to a error in which the background amplitude threshold is too low. The error message reads " The maximum number of attempt (100) was reached when twing to find a location that is below the	latency applied.	Also from Seequent: The second time you run the CAT tool only affects the Located database (it alters the Monostatic channel), not the Data database. That is why if you do run the			
roduction and inancial Data									
ssons Learned and						determine CAT tool again, you only need to recreate the Located database.			
uality Observations					background threshold of (inputted threshold value). The lowest data value found was X. Adjust your background threshold. Consider an alternate TOI and/or project		(2) you can see how the monostatic channel gets altered in the Located database by displaying a breakout channel from the monostatic array: create a new channel called Monostatic[5] - this will populate a channel with the 5th gate of the monostatic array - which you	n see how the monostatic channel id in the Located database by a breakout channel from the c array: create a new channel called c(2) - this will populate a channel with te of the monostatic array - which you different (after you run determine	
cycle Bin e Contents									
e Contents					depth. Review your Data Processing and Background Removal/Leveling parameters. "				
					This warming idciates that no values in your grid are below background for the given TOI and depth.		will see is different (after you run determine CAT), then the Monostatic_5 channel.		
	Ę	SLAM Mounting Adapter		11/1/2022	The 1/4-20 threading on the stencil mounting adapter drilled through the base of the stencil and punctured the electronics causing the equipment to malfunction.	Mounting adapters for stencil will have different lengths of exposed threading. Operators need to assure a spacer is being used if the length of exposed threading exceeds the thickness of the mounting plate (1/4 in thickness).	Always measure your exposed threading and determine if you need a spacer prior to installing the mounting adapter. This should be done initially and every time a mounting adapter needs to be replaced.	Other	SLAM, mounting adapter, threading, washer, spacer
						Fender washers can be used to take up any excess space.	Inspect your equipment daily and look for any signs of wear and tear. Replace mounting adapters or other hardware as neccessary.		
	BU	HDF5 File Import Error - Oasis Montaj Version 2022.1 (20220602.26)		7/8/2022	When attempting to import any HDF files (dynamic or static), an error was recieved stating "nullable object must have a value". Not allowing any import of HDF files into Oasis.	The solution was to remove any manually input underscores in your database naming conventions. For example, "RCC_330mmkb_SAM" target" must be changed to "RCCS350mmkb_SAM" target". This was not an issue in previous Oasis versions. This is with Seequent had to say about it, "Although we don't spring an error or have validation for users using an underscore in their database perfixes we do stronol visiouruage it. Ald or processor.	Avoid using any underscores in your naming convention of databases in Gasis Montaj Version 2022.1 (20220602.26).	Other	Oasis Montaj Version 2022.1 (20220602.26) HDF Import



Engineering, planning, and consulting services for complex environmental and infrastructure challenges



Weston Solutions, Inc.

Questions?



Remember, failures are opportunities to learn. They aren't a bad thing unless you keep making the same mistakes over and over.



Want To Know More?

Harry Wagner, CQM MMRP Geophysical QC Manager Weston Solutions, Inc. Harry.Wagner@WestonSolutions.com

Garrick Marcoux, PGp MMRP Geophysical Group Manager Weston Solutions, Inc.

Garrick.Marcoux@WestonSolutions.com

865-566-1013

Elise Goggin QA Geophysicist USACE EM CX Elise .M .Goggin@usace .army.mil 256-640-5822

Trust. Performance. People.

